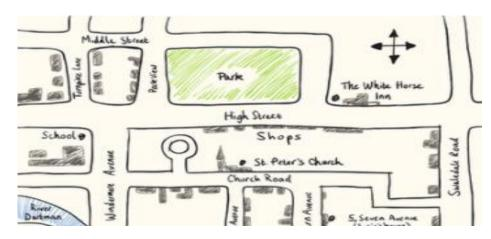
Land Use Knowledge Organiser

What should I already know?

- Great Britain is an island it is surrounded by seas
- There are four seasons affects farming
- We have looked at maps and simplified keys when we plotted our journeys



aerial view- looking directly down on an area



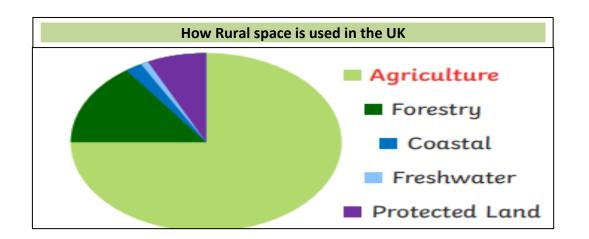
Sketch map - a map drawn from observation and representing the main features of an area

Vocabulary		
agriculture	farming and the methods that are used to raise and look after crops and animals	
cartographer	somebody who draws and produces maps	
coastal	an area of land close to the sea	
forestry	an area of land covered by forest	
freshwater	naturally occurring water (e.g. lakes)	
landmark	an object or feature of an area, e.g. school, church	
population	all the people who live in a country or area	
protected land	areas of land reserved for protecting nature	
recreation	an activity done for pleasure e.g. playing golf, hiking.	
retail	shops where people can buy items	
scale	the relationship between distance on a map to distance on the ground	
symbol	a mark used to represent an object	



Key - the key on a map or diagram is a list of the symbols used and their meanings

How is land used?			
90% of land in the UK is rural	10% of the UK is urban.		
Housing	Housing		
 Factories 	Factories		
Education	Education		
Recreation	Recreation		
 Business 	Business		
Farming	Healthcare		
	Transport		
	Retail		



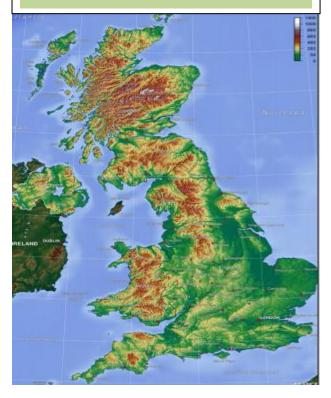
Large urban areas of the UK

- London Birmingham
- Manchester Liverpool
 - Leeds Newcastle



urban - belonging to, or relating to, a town or city

Topographical map



Farming in the UK

- Growing grains
- Growing fruit and vegetables
- Growing flowers
- Growing grass
- Breeding animals for meat and other produce e.g. milk and eggs



rural -places that are far away from large towns or cities